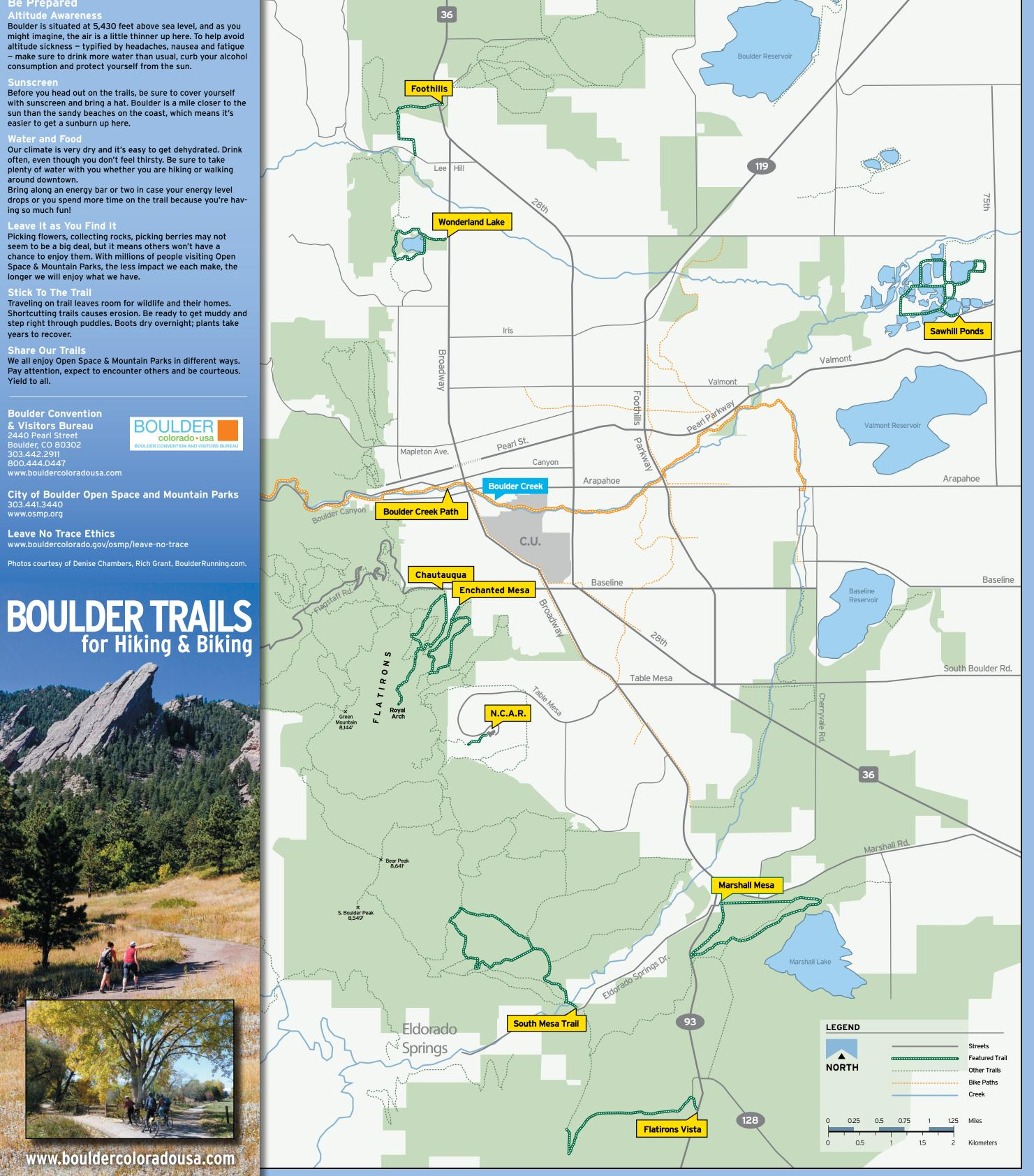
### Be Prepared

2440 Pearl Street 303.442.2911 800.444.0447

colorado•usa

Leave No Trace Ethics





## **Enchanted Mesa** McClintock Trail

		8,300'
		7,300'
		6,300'
		5,300'
Distance	2 miles	

Distance	Z miles
Elevation	5,675' - 6,140'
Difficulty	Easy
Estimated Time	1.5 hours
Restroom	Yes
Parking	Yes

McClintock Trail slopes slightly downhill into the forest, toward a stream. But what goes down must also go up. Expect this trail to climb slightly to a stone bridge where it intersects with the Enchanted Mesa trail. Listen for the soothing trickle and burble coming from the gully downslope from the trail. Parking lot at the trailhead and street parking around Chautauqua Park and the Chautauqua Auditorium. Please do not park in cottage neighborhood.

South Mesa	a Trail	
		8,30
		7,30
		6,300
		5,300
Distance	1.5 miles	
Elevation	5,350' - 5,650'	
Difficulty	Moderate	
Estimated Time	2 hours	
Restroom	Yes	

Start at the southern end of the Mesa Trail near Eldorado Springs. The path is wide and starts easy enough crossing the South Boulder Creek, but quickly turns steeper. The payoff is worth it as it yeilds incredible views of amazing

Yes

## Chautauqua **Royal Arch**

🚺 <del>, ,</del>

	8,300'
~~~~~	7,300'
	6,300'
	5 300'

🚺 <del>, 1</del>

Distance	3 miles
Elevation	5,710' - 6,950'
Difficulty	Moderate
Estimated Time	2 hours
Restroom	Yes
Parking	Yes

The Royal Arch trail is so dubbed for the natural rock arch formed at the top of this hike, which provides for a magnificent bird's eye view of Boulder, Golden, and Denver. Though less than a mile long, it takes 45 minutes to an hour - each way - gaining over 1,000 feet in elevation. Parking lot at the trailhead and street parking around Chautauqua Park. Please do not park in cottage neighborhood. Overflow parking is available along Baseline Road.



### Foothills ক্ৰি দ

Distance

Elevation

Difficulty

Restroom

Parking

**Estimated Time** 

**Marshall Mesa** 



## **Flatirons Vista**

		8,3
		7,30
		6,3(
		5,3(
Distance	3.9 miles	
Elevation	5,925' - 6,088'	
Difficulty	Easy	
Estimated Time	1.5 hours	
Restroom	Yes	
Parking	Yes	

🚮 📩 🛪 🕹

8.300'

7,300

6,300'

5.300

The name says it all. This relatively flat trail is a terrific showcase of Boulder's Flatirons. Follow the trail west toward Eldorado Canyon on the Doudy Draw trail through endangered tall grass prairie for a nice, open hike or run. Be on the lookout for wildflowers in the spring and summer months. Turn back after the stream crossing to make this hike almost 4 miles.

### **Boulder Creek Path** ক্ৰ দ হ

8,300'
7,300′
 6,300'
5,300'

Distance 2-6 miles Elevation 5,350' - 5,750' Difficulty Easy **Estimated Time** 1 hour Restroom No Parking Yes

This popular strolling, jogging and biking trail takes you from Central Park in downtown Boulder up the canyon. The incline is slight but constant, which means your way back is all downhill. The trail is a combination of paved and packed dirt taking you through woods and along Boulder creek, alternating between sunny and shady spots.

# NCAR - Nature Trail 🚮 🖬 🕹

		8,300
 	 	7,300'
 	 	6,300'
 	 	5,300'

Distance	0.6 miles
Elevation	6,100' - 6,175'
Difficulty	Easy
Estimated Time	30 minutes
Restroom	Yes
Parking	Yes

The Walter Orr Roberts Nature Trail, on the grounds of the National Center for Atmospheric Research (NCAR), is the nation's only interpretive weather trail and is wheelchair accessible. Located in the midst of great flora and fauna with a breathtaking backdrop of the flatirons, the trail's purpose is to spotlight Colorado's wild weather along the Front Range. The trail features 11 plaques focusing on an observable weather-related phenomenon. For a longer hike, take the Dakota trail to the Mesa trail.

## Wonderland Lake

কুঠ শ দ


		8,300'
		7,300'
		6,300'
		5,300'
Distance	1.6 miles	

Distance	1.6 miles
Elevation	5,510' - 5,585'
Difficulty	Easy
Estimated Time	1 hour
Restroom	No
Parking	Yes

Park in the lot on the west side of Broadway just south of Utica Ave. This partially paved and packed dirt trail loops around Wonderland Lake and mingles with the nearby neighborhood. The trail is mostly flat and very peaceful.

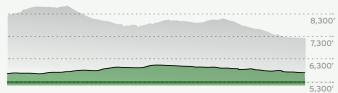


### rock formations.



### Marshall Mesa

Parking



🚻 📩 🐼 🖬

Distance	2.2 miles
Elevation	5,515' - 5,715'
Difficulty	Easy
Estimated Time	1 hour
Restroom	Yes
Parking	Yes

Learn all about the coal mining and geological history of the area while getting in a great hike with even better views. You can do a loop back down the Marshall Mesa trail or connect to the Greenbelt Plateau trail for an extended out-and-back run, hike or ride (bicycles and dogs are allowed on the Community Ditch and Greenbelt trails).

	0,500
 	7,300'
 ~~~~~~~~~~~~~~~~~~~~~~~~~~~~~~~~~~~~~~~	6,300'
	5,300'

2.2 miles

Easy

1 hour

No


Rolling terrain with magnificant views of the flatirons

beginners and trail runners, as well as hikers.

Yes

and valley. This multi-use trail is great for mountain bike

5,541' - 5,725'



Distance	1.2 miles	
Elevation	5,100' - Little Change	
Difficulty	Easy	
Estimated Time	40 minutes	
Restroom	Yes	
Parking	Yes	
Dogs must be leashed at all times west of the		

Dogs must be leashed at all times west of the main parking lot.

You might forget you're in arid Colorado on one of the trails that wind around Sawhill Ponds, 18 ponds in all. The area is an old gravel mine now reclaimed and filled by groundwater. This wildlife preserve is home to a variety of waterfowl, fish, birds of prey, amphibians and reptiles.

Distances From **Central Boulder** 

Mountains Mesa Trail South Mesa Trail Boulder Creek Path

**Trail Locations** 

Plains Foothills Wonderland Lake Marshall Mesa Sawhill Ponds Dowdy Draw

Within 10 miles Foothills South Mesa Trail Marshall Mesa Sawhill Ponds Dowdy Draw

Within 2 miles

Wonderland Lake

**Boulder Creek Path** 

Mesa Trail



Voice and Sight Dog Tag Program

On most trails, visitors can walk their dogs on leash. If dog guardians wish to walk their dog off leash, they must be registered in the Voice and Sight Tag Program. The program helps dog guardians understand voice and sight control standards and helps to reduce conflicts which can occur with visitors, other dogs and wildlife. Learn more at www.voiceandsight.org.